### Leica Geosystems - when it has to be right

Revolutionising the world of measurement and survey for nearly 200 years, Leica Geosystems, part of Hexagon, creates complete solutions for professionals across the planet. Known for premium products and innovative solution development, professionals in a diverse mix of industries, such as aerospace and defence, safety and security, construction, and manufacturing, trust Leica Geosystems for all their geospatial needs. With precise and accurate instruments, sophisticated software, and trusted services, Leica Geosystems delivers value every day to those shaping the future of our world.

Hexagon is a global leader in sensor, software and autonomous solutions. We are putting data to work to boost efficiency, productivity, and quality across industrial, manufacturing, infrastructure, safety, and mobility applications.

Our technologies are shaping urban and production ecosystems to become increasingly connected and autonomous - ensuring a scalable, sustainable future.

Hexagon (Nasdaq Stockholm: HEXA B) has approximately 20,000 employees in 50 countries and net sales of approximately 3.8bn EUR. Learn more at hexagon.com and follow us @HexagonAB

Swiss Technology
by Leica Geosystems

Copyright Leica Geosystems AG, 9435 Heerbrugg, Switzerland. All rights reserved. Printed in Switzerland - 2020 Leica Geosystems AG is part of Hexagon AB. 793504en - 11.20



Leica iCON build





Leica iCON site


## Leica iCON build

Custom-built solutions for **Building Construction** 











## Leica Geosystems intelligent CONstruction

## Enhancing your performance

Leica iCON build construction software provides you with unseen versatility and flexibility for modern building construction digital workflows. Designed to be a fully comprehensive construction tailored software solution, Leica iCON build enables you to be more efficient by improving speed, performance and accuracy for all positioning related tasks.



# Custom built for Building Construction

Leica iCON build is specifically designed for construction.
Construction professionals can complete layout, as-built and verification tasks easily with speed and accuracy, leading to more efficiency and less rework on site.

- Innovative
- Smart workflows
- Easy to use

## Complete Construction Portfolio

Leica iCON build is the core central interface to the complete range of iCON sensors enabling construction companies and field crews to learn its functionality once and be able to choose the right tool for their projects.

- Less training
- Reduced downtimeFlexibility for projects

## Digital Construction made easy

With a wide range of data support in Leica iCON build, field crews can benefit from modern digital construction workflows, helping to complete projects on time and under budget.

- Fas
- Accurate
- Exceptional layout functionality

## **Leica Geosystems**

## Your trusted partner

A site only works if all parties involved can expect professionalism in the execution of the individuals' tasks – resulting in strong partnerships. To ensure that Leica Geosystems fulfils highest expectations and is chosen as your partner, we continually focus on six areas.




## **Innovation**

- Ensures the most exciting and best user interface tailored to your needs
- Ensures keeping things simple for our users which require innovative solutions
- Ensures we listen to you and understand your construction applications



## Versatility

- Through iCON build software that extends to grow your business
- Through exploring related segments
   by adding individual apps
- Through interchanging equipment between GPS & robotic total stations



## Quality

- In listening to your needs
- In the expertise of our sales & support teams
- In manufacturing and all development processes



## Reliability

- Of commitments made
- In meeting technical specification of our products
- In our products in the field



## **Partnership**

- By using Leica ConX remote support and data synchronisation
- By access to dedicated teams for consultation, support, webinars and frequent training.
- By listening to your ideas, recommendations and problems



## **Trust**

- Our professional advice, be sure to work with the best adapted solution
- Our built-in checks, iCON build will keep you within project tolerances
- Our future software improvements that deliver attractive Customer Care Packages (CCPs)

## Construction Cloud Connectivity



## Ensure data integrity:

- Connect to industry leading construction cloud services.
- Always work with the most reliable and up-to-date design
- Record as-built, verified data and report back to the office for progress tracking and quick decision making.



- Remotely & online support your field crews.
- Monitor operations remotely by assigning work and providing positioning & reference data.
- Share updates and corrections to reference model data in real-time across the project.



## MapOPS +

Measure Bar +

measure functions,

feedback, linked to

controller hard key

visual and audio

Configurable

to trigger

measurement,

auto-switches to

app specific task bar

Info Panel

Simple and

give clear &

configurable panels to

immediate data and

Point ID

measure results

including user

guidance.

16.391 🔻 0.005

Intelligent map controls including Smart Zoom & Auto-Pan. Manage data and graphical contents of map with Point List, File & Layer controls and clever viewing options.

### Do more with Leica ConX

## iCON prep

### Data preparation and as-built checking

- Prepare your field project in the office using the common iCON user interface
- Verify design data before releasing to field crews
- Check as-built data and compute distances, angles,
- Share project and jobs via cloud connections and ConX

## Leica iCON build

## Profit from your investment



## Philippe Richard, Productivity and Ergonomy R&D Director at Bouygues,

**Project**: Grand Equipment Documentary Facility (GED Project), Paris **Application**: Digital Layout and documentation aligned to BIM processes

"Thanks to this new solution, our layout specialists can layout faster and therefore have more time to ask questions and be more confident about what they are doing. This has helped to increase the efficiency within the team as they can complete their tasks quicker and with less stress," explains Richard. "By introducing BIM processes onto Bouygues' construction sites and training our employees on digital construction layout techniques, we were able to layout 3-4 times faster as well as to increase accuracy."



## Mark Paterson, Site Manager, Hanham & Philp Contractors, New

Project: New Builds and Refurbishment for Commercial Construction Application: Digital Layout, dilapidation and verticality checks

"We've fully embraced the no-strings approach! Once we saw it in action, we just couldn't believe how much more efficient it would make setting out, dilapidation and verticality checks". Hanham & Philp Contractors will benefit greatly from the improved speed and accuracy of the Leica iCON iCR70. Combined with the simple and easy to use software, this solution is a true game changer in the vertical construction industry.



### Mike Sharp, CEO at Mike Sharp & Son, United Kingdom

Project: Construction of luxury residential single and multi-family properties **Application**: Digital layout and as-built verification

"When we realised that we lose lots of time in the layout process, we started to look for modern alternatives that help us facilitate the whole layout process. One of the reasons why we choose the Leica iCON solution is the ease-of-use of both, instrument and software. The intuitive software interface makes it simple to operate, even for employees without a professional layout background".

# Ownership Leica iCON

## High quality, lowest cost of ownership

Leica iCON with its high quality manufacturing and a range of Customer Care Products, ensures significantly reduced downtime. Periodic preventative maintenance will maximise productivity through training and innovative software improvements. Leica iCON offers the lowest cost of ownership and highest residual value.

### The iCON build product portfolio enables you to select your individual solution.

Invest in the solution you need today and have the flexibility to expand your product portfolio based on your future

### Leica iCON iCT30 Layout Tool

Easy-to-use and durable layout tool for one person operation.





## Leica iCON iCB50/70

Intuitive, powerful and scalable series of total stations for routine construction tasks on site.



## Leica iCON Prep

### Leica iCON iCR70

Mid-range robotic total station with one-button operation.



## Leica iCON iCR80/80s

High-end robotic total station with superior prism aiming, lock and re-lock technology.



## Leica iCON build field software

Core central interface to all iCON sensors and devices with unmatched simplicity but no compromises on functionality.

Leica ConX

Cloud-based collaboration tool

allows you to manage, monitor and

share in real-time your connected

construction projects, including

third party platforms.



Easy data computation and preparation tool with the same user interface as the iCON field software.



Robust, lightweight tablet PC with multi- touchscreen and versatile communication capabilities.



## Leica iCON iCG30/iCG70 Construction GNSS Smart

Antennas for construction applications.

## Leica iCON build

## Straightforward software design

### Learn how to gain productivity with iCON build

- One software solution: covers all your measurement tasks
- Complete construction portfolio: iCON build user interface works with all iCON total stations and GNSS.
- Speed up: get familiar with simple and intuitive software in
- Focus on the job: let built-in intelligence guide you to results





Search Pilot

Do it right: colour coded warning system forces to keep tolerances



More performance: add individual apps any time



### Learn how to structure your data and create work packages

- Enable easy object driven layout with support of IFC design models
- Import DXF. DWG and DGN files with no need for prior conversion in the office
- Treat layers and files the same way with MapOPS+
- Reduce model content to relevant objects only with easy to use with Tree view, Limit box and isolate tools
- Stake Out list: create work packages for quickest layout process including Autostake for MEP & HVAC workflows.



## 3D Orbiting Status Bar + Let's you orbit your Clear status model in 3D and information PLUS switch to 2D plans shortcuts to most frequent tools

## IntuiNav + Intuitive icons. traffic

**Tool Bar** 

application

Contains most

relevant tools and

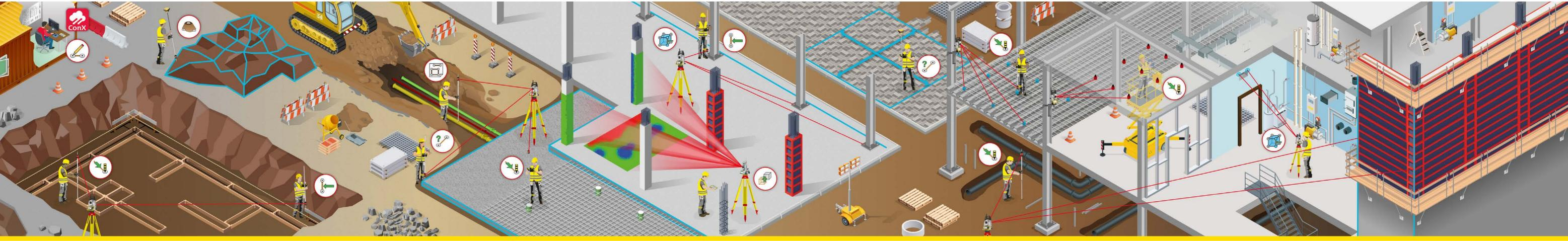
functions tuned per

light colour codes and wizards for secure decision making. Straightened map via Split Screen and 3D graphics for clear data

representation.

## Leica iCON build

The complete solution for all positioning and measuring tasks on site





## Leica iCON. **Understanding construction.**

### Leica iCON build provides unmatched versatility and flexibility.

It enables you to carry out all positioning related tasks with just one solution. In addition, each iCON build application offers unique features and benefits, performance and accuracy.

### Customize and extend your iCON field toolbox.



"EXTEND YOUR BUSINESS TO EARTHWORKS" iCON build is part of the unique iCON field toolbox, providing you with one solution for all your construction tasks across the entire job site. iCON field offers you the possibility to extend and customize applications according to your needs.

www.leica-geosystems.com/icon



### **Applications**

- Point Pilot for fast and intuitive input of plan
- Create points, arcs, lines, anchor bolts, patterns etc. within seconds
- Create centre points, mid points and intersections points from design data quickly and easily

- Easily replicate digital blueprints
- Fix incomplete data in the field by adding missing structures
- Immediate response to changes on site

Update plans to reflect true situations



- Layout control lines, parallels, perpendiculars or arcs and align structures in relation to them
- Apply horizontal and vertical offsets
- Stake out strings to mark elevation for curb reference

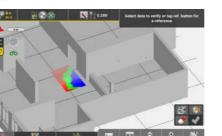
- Aligning columns and anchor bolt patterns easy and fast
- Simply rebuild and extend incomplete structures Monitor offset value to speed up form work erection
- Repeatable positioning of profile boards and precise transfer of alignments eliminating risk of board damage



### Applications

- Calculate volume of a stockpile or pit, comparison between surfaces or to the elevation
- Apply compaction factor in relation to your material

- Accurate and flexible volume calculations, independent of
- Calculation of truck loading considering compaction factors
- Balance out Cut & Fill for optimised material and machine usage
- Monitor ongoing progress of earthworks



## **Applications**

- Simple use of points and scans to verify against design at the right stage of the project.
- Easy selection of reference for real-time infield comparison Optimised heatmap to highlight points out of tolerance easily on site

### Benefits

with reporting capabilities.

tracking and archiving

- Highlight high and low spots for concrete pours to enable quick
- Verify on site correct placement of walls, slabs, columns, pipes etc
- Quick in field decision making based on facts during construction. Direct export and reporting of verified data for project progress

## Checks



### **Applications**

- Check distances (horizontal, vertical, sloped)
- Check grades and angles Check area and perimeter in 2D and 3D
- Info panel shows all results at a glance supported with
- graphics in map

### Benefits

- Verify on site correct placement of walls, formwork, columns,
- Decide in the field based on facts rather estimates Precise input for pre-fabrication of manholes, ventilation systems, windows or orders of sand, pavement, etc.

## Points & MEP Layout



### **Applications**

- Simply lay out sketched or imported points directly from the map Intuitively navigate to selected hanger, slit, insert, conduit,
- Auto-select next point from list or the nearest from current location

### Benefits

- Optimised in/out, left/right display via split screen and viewing options
- Colour code clearly indicates quality of laid out points
- Integrated tolerance checks increase precision and reduce errors Important point info available as code in info panel, e.g.





### **Applications**

- Capture points, lines or arcs in one step with immediate graphical representation
- Apply codes per point and store measurements
- automatically
- Unique Start/Stop line feature accelerates line creation

- Reduce site visits by visually verifying the measurements
- Assign as-built data to individual layers while collecting
  - Back-up your control lines
  - Store accurate 3D data as base for any CAD/BIM office operation or architectural planning